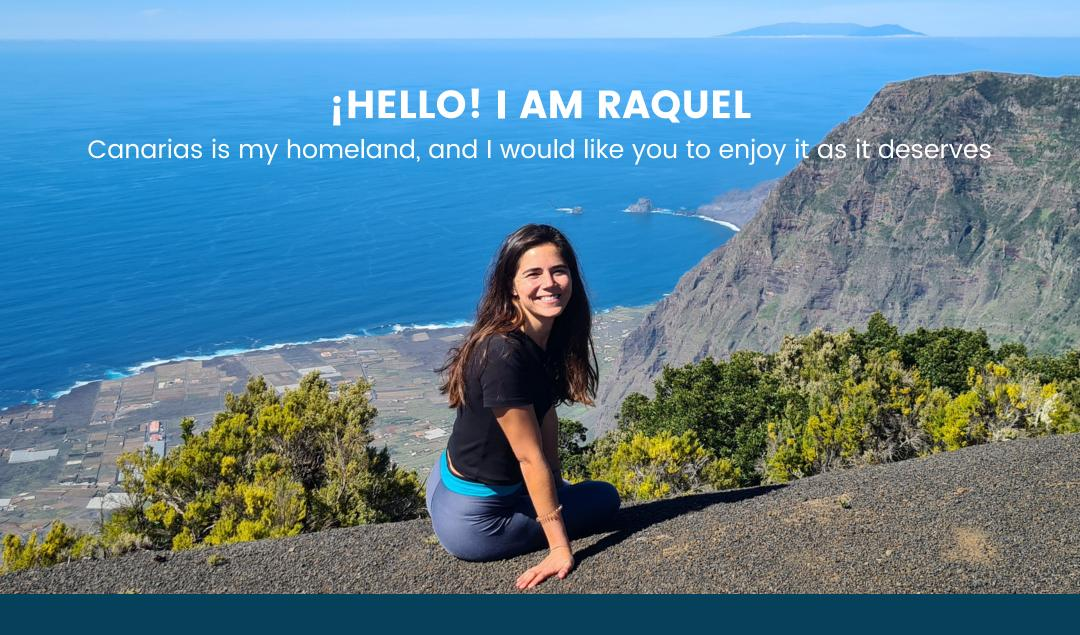


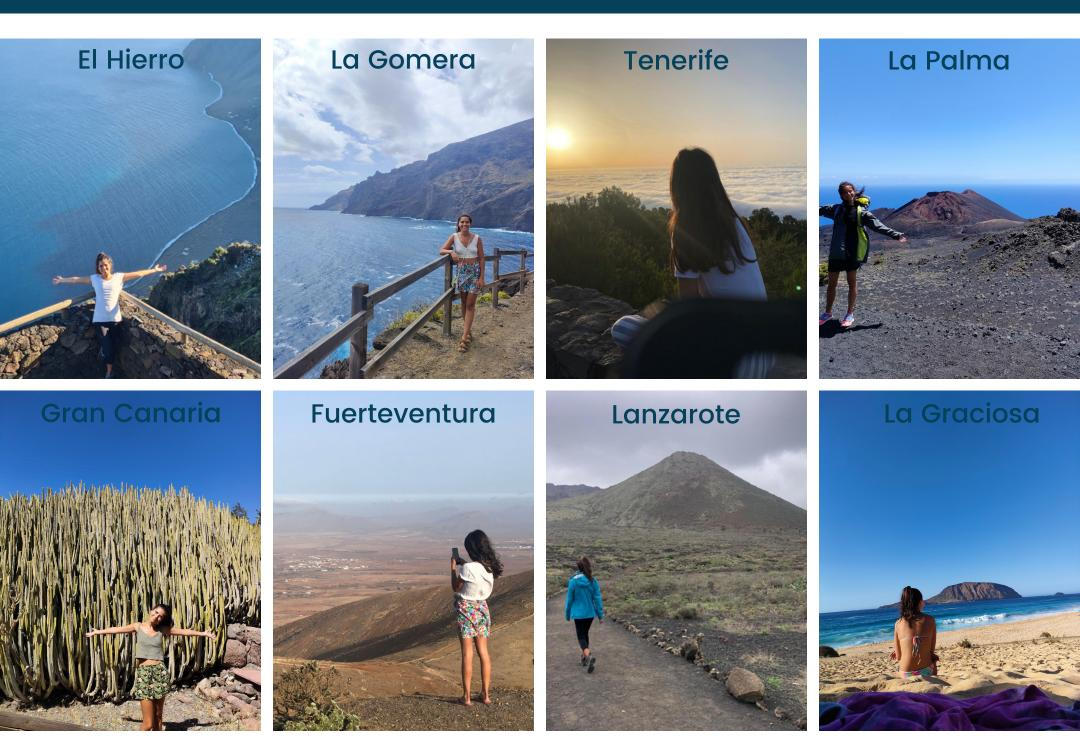


This guide was created in collaboration with Vagamundo Hostel to help its guests in organizing their trip and gaining a better understanding



#### THIS MINI-GUIDE INCLUDES:

- Introduction to the nature of the Canary Islands
- Introduction to the history and culture of the islands
- Useful tips for traveling to La Palma: weather, transportation and other recommendations



I finished my challenge living two months on each island! to know them depthly and to recommend places and activities that I have tried by myself

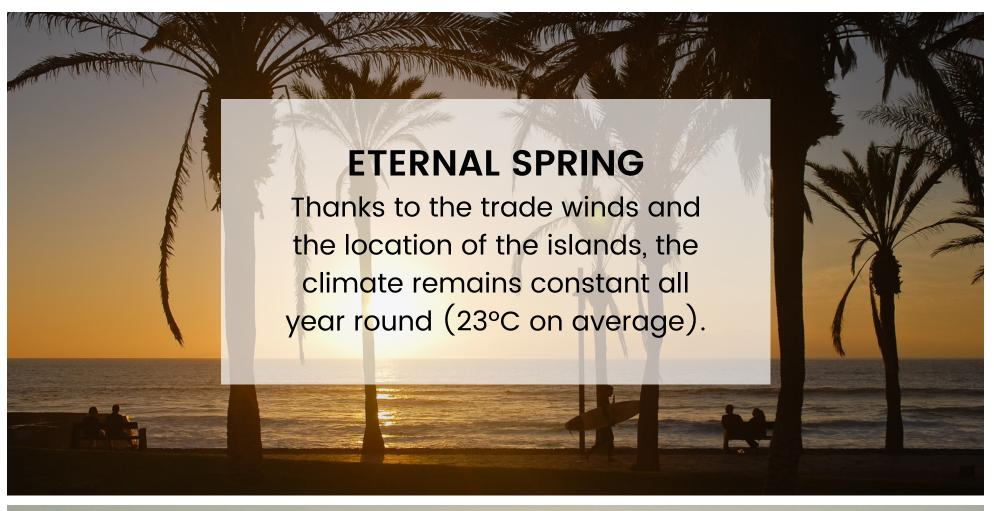
# TO SHOW YOU THE RANGE OF POSSIBILITIES THAT THE ISLANDS HAVE TO OFFER YOU

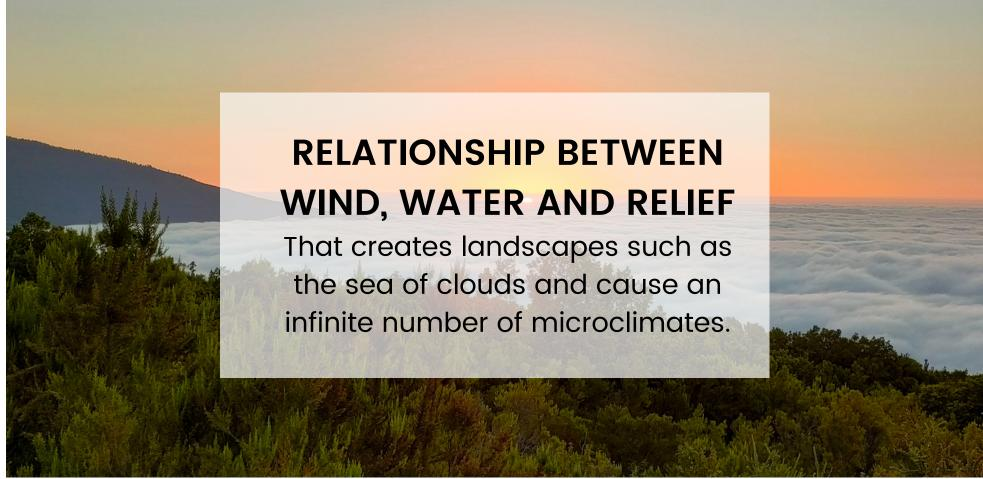
Do you know what's special about Canary Islands?

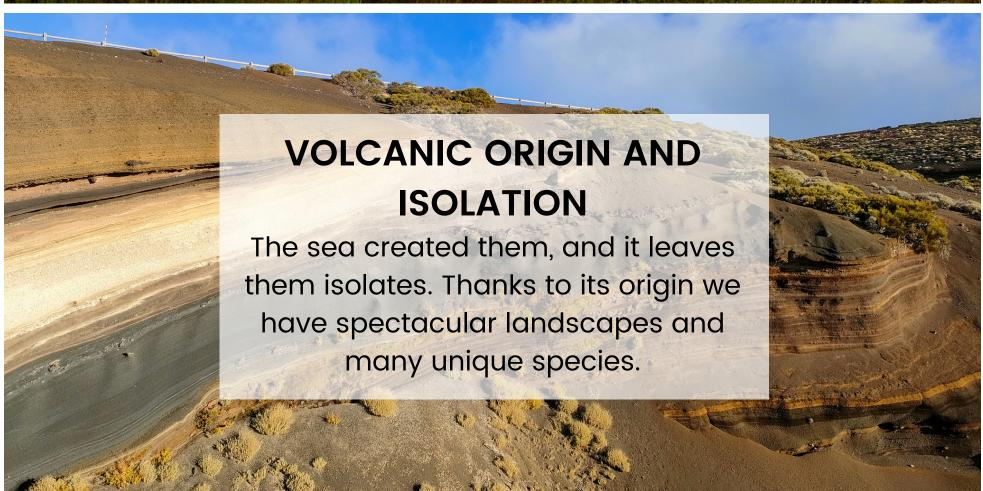


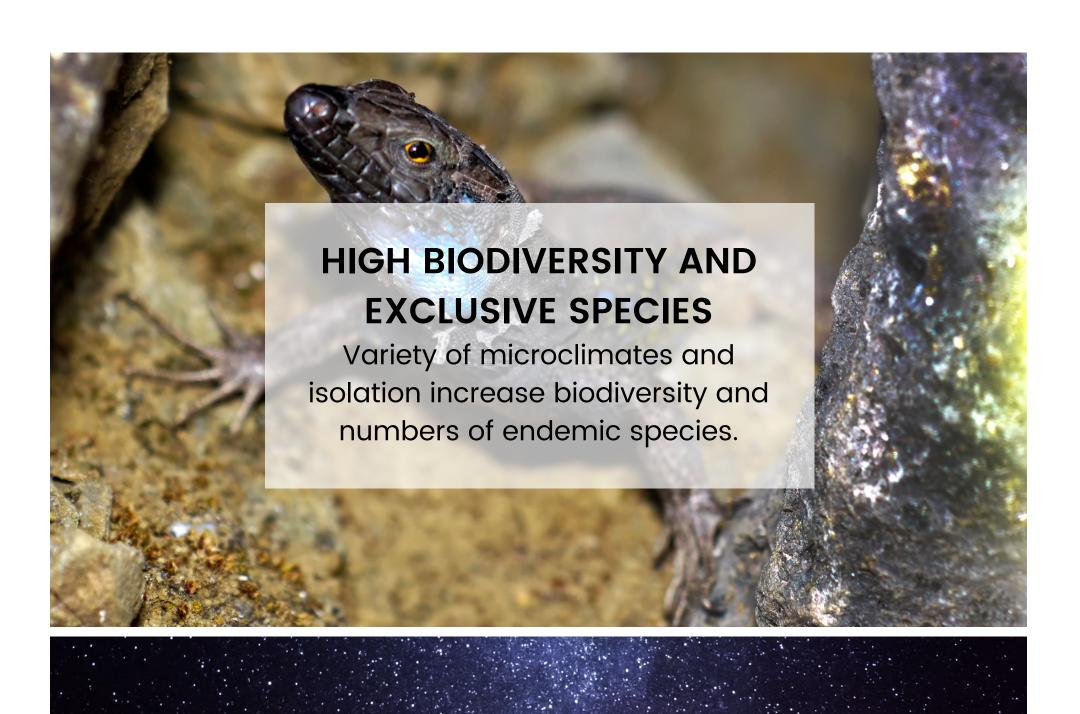
#### **CANARY ISLANDS IS MAGIC**

Canary Islands is nature. And there is a mixture of factors that make it special









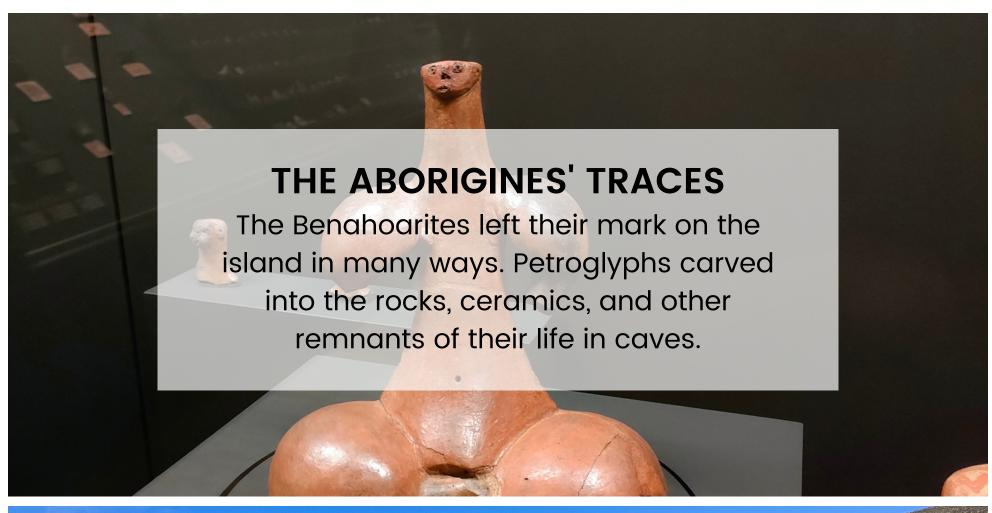
# ONE OF THE BEST SKIES IN THE WORLD

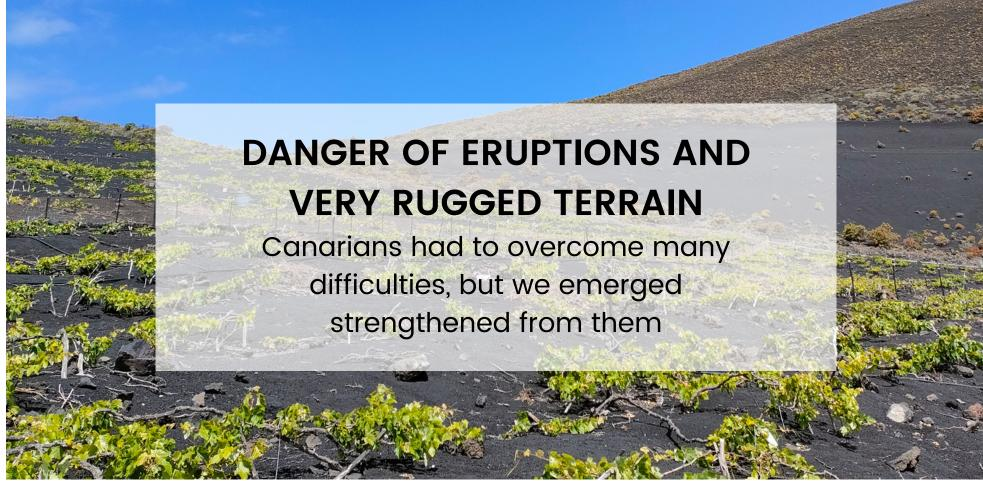
Because of the location, the climate and the law of the sky, which protects it.

# PARADISE FOR OUTDOOR SPORTS Excellent conditions all year round for scuba diving, cycling, paragliding, trekking....

#### **CANARY ISLANDS IS HISTORY AND CULTURE**

A history marked by hardship. A culture characterised by a fighting spirit and a strong identity forged over centuries of intermingling among Africa, Europe and America.













### LA PALMA

Among the Canarian family, La Palma is the most vain sister.

She loves to wear her green dress and go for a stroll, showcasing her curves. She is called 'the pretty one,' and it's not just about her appearance but also her inner beauty. She adores the night because in the darkness, she lets her dreams soar and fantasizes about one day conquering the stars.



#### TRAVEL TIPS FOR LA PALMA

#### **TRANSPORTATION**

- The most advisable option is to have a car to explore the island thoroughly, as there are many places not accessible by public transportation.
  - The most reliable car rental company is <u>CICAR</u>.
  - Although the island looks small, it takes quite some time to get from one end of the island to the other. Especially in the northern half, the roads are winding, and driving can be challenging at night without streetlights. There are no highways."

From Vagamundo Hostel to

■ Santa Cruz: 40 min.

• Fuencaliente: 1 hour

Santo Domingo de Garafía: Ih 15 min

Barlovento: 1h 30 min



Road map and driving times from your accommodation, Vagamundo Hostel

If you don't have the opportunity or don't want to rent a car, the bus service is <u>Tilp</u>. You can download all the routes and schedules <u>here</u>. I also recommend downloading the app <u>here</u>.

• These are the direct lines from the hostel:

Line 8: Los Llanos - El Paso

■ Line 24: Los Llanos - El Remo

■ Line 27 y 29: Los Llanos - Puerto de Tazacorte

Line 110: Los Llanos - Punta Gorda

■ Line 210: Los Llanos - Fuencaliente

■ Line 300: Los Llanos - Santa Cruz de La Palma

Ticket price: from €1.50 to €2.60 depending on the distance. There is
no discount pass for tourists (only for residents). You can pay in cash
with a bill of €20 or less

#### TRAVEL TIPS FOR LA PALMA

#### **CLIMATE**

- In La Palma, being such a mountainous island, there are many microclimates, and the weather can change suddenly from one moment to the next.
- The west is often sunny. The north tends to be rainy and colder than the south. In the summit areas, like Roque de los Muchachos, temperatures drop significantly.
- The north coast is the wildest, inaccessible, and with strong currents. The most comfortable swimming areas are in the middle of the island (both east and west).



#### WHAT TO BRING

- The best thing to do when you visit the island is to bring some winter and summer clothing (swimsuit, coat, lighter clothing...). A raincoat is especially useful in the laurisilva forest. Since many beaches have stones, water booties can be super useful.
- This island is best explored on foot. Don't forget your hiking boots!

#### **USEFUL WEBSITES**

- La Palma hiking trail website is very well-detailed and up-to-date. It's important to check it because trails are closed sometimes due to landslides or fire risk. Always check it before you go here.
- This website is great for checking the weather, but especially for tide information. Knowing when low tide occurs, is important when swimming in some natural pools. If you walk along the volcanic coast when it's near low tide, you'll discover gems like the one in the photo. ¡But be careful!



#### I HOPE THIS MINI-GUIDE HAS BEEN HELPFUL

With Your Local Planner, I help travelers in gaining a better understanding of the island and its nature, and in discovering special places away from the beaten tourist paths to have a close experience of our culture.

# THIS IS JUST A SAMPLE, THE GUIDES INCLUDE MUCH MORE AND ARE PERSONALISED!

- Information about the nature, history and culture of the island.
- Map divided by zones with the places to visit and an explanation of each place, with its local tips and tricks.
- Selection of activities according to your interests
  - If you like hiking, I choose the best ones for your level and explain everything about them.
- Where to shop, contributing to local commerce
- Traditional festivities or street markets on your dates
- Recommended homemade food restaurants
- Typical dishes to try
- An idea of a day-by-day itinerary if you feel like following it
- Worthwhile documentaries and music from the island

## FOR STAYING AT VAGAMUNDO HOSTEL YOU GET A DISCOUNT ON YOUR PERSONALISED GUIDE!

LET'S TALK ABOUT
YOUR IDEAL TRIP

#### **READ WHAT OTHER TRAVELLERS HAVE TO SAY**



Your Local Planner has been a new experience that we wanted to try. Have a local guide just for us. The result has been fantastic! Thanks to Raquel We have known very non-touristy and very beautiful places that we would never have seen otherwise. The guide has been completely tailored to us, beaches, hiking routes, water activities, gastronomy, Canarian culture... since there were 7 of us with different concerns. It has been an experience that we will undoubtedly repeat.



#### Isora Gonzalez Roca

17 reviews · 49 photos

★★★★★ One month ago

Don't hesitate to plan your trip with Raquel. She made me guides for Fuerteventura, Lanzarote and La Graciosa and it was the best I could do. You save a lot of time searching on your own because you are ready to go. In the guides she tells you everything, but the best thing is that she tells you which places are more touristy and which are less, so that you can decide which one you want. She gives you places where the locals go and always with tips and locations and very importantly instilling care and respect for the environment and tradition. Without a doubt, if I travel to more islands again, I will choose it. It's 100% worth it.



#### Alejandro Ramos

2 reviews

★★★★★ One month ago

I am left without words to describe Raquel, it has been more than 3 years traveling to Tenerife and I have discovered another island...

Raquel personalizes the guide in detail and when you arrive on the island she is attentive to everything you need, even proactively communicates with you (in my case to communicate heat alerts).

A 10 experience from start to finish.



#### Read more reviews <u>here</u>

#### LEARN WITH MY CONTENT ABOUT THE ISLANDS



yourlocalplanner

Siguiendo V



•••

167 publicaciones

2015 seguidores

805 seguidos

Raquel - Your Local Planner Canarias

Guías de viaje personalizadas 😏 viaja por tu cuenta con mis recomendaciones 🧟

Reto dos meses por isla 🌭 Completado 👺 Tenerife 📍

⊘ linktr.ee/yourlocalplanner

malavidaexperience, robertorocca, elena\_tullio y 258 más siguen esta cuenta











Viajeros

Reviews

La Palma

Podcast

Experiencias

Gastronomía

Ejemplo guía



# THANK YOU! WE HOPE YOU ENJOY YOUR TRIP VERY MUCH

